
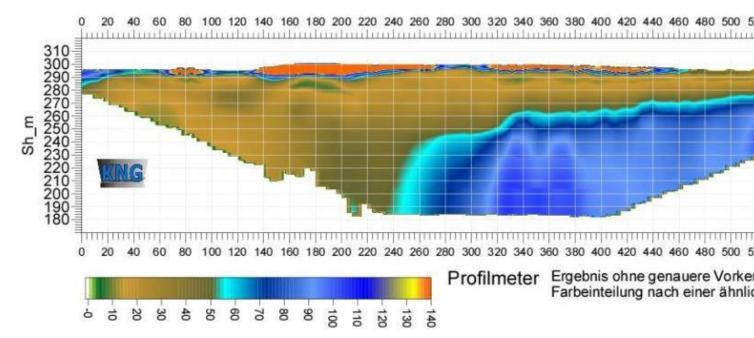
drilling profile in comparision with depth sounding and ERT




ERT: The result of the Analysis and subsequent interpretation can be adjusted by an additional well log on subtleties.

Without further knowledge it can be interpreted by means of *high-quality*-analysis clearly thicknesses and depths of clay/silt, sand (with aquifers), topsoil and galleries:



With subsequent drilling (drilling profile) resistors of aquifers and other objects can be verified.



Profilmeter Angleichung der Farbskala Rechts im Bild: bekannte S Bohrergebnis: verwitterter